
#### Well, White's Creek



LMC Heritage Advisory Committee Marghanita da Cruz, 15 November 2014

### **Surgeon John White**

- Surgeon-general to first fleet on sea and land
- Less than impressed by Cook's view of Botany Bay
- Commissioned charlotte medal
- Duel with Balmain
- Returned to England 17 December 1794 with new son.
- Rachel Turner (son's mother) married
   Thomas Moore in 1796
- 1823 son returns sells land to Redmond
- Journal with plates by Thomas Watling

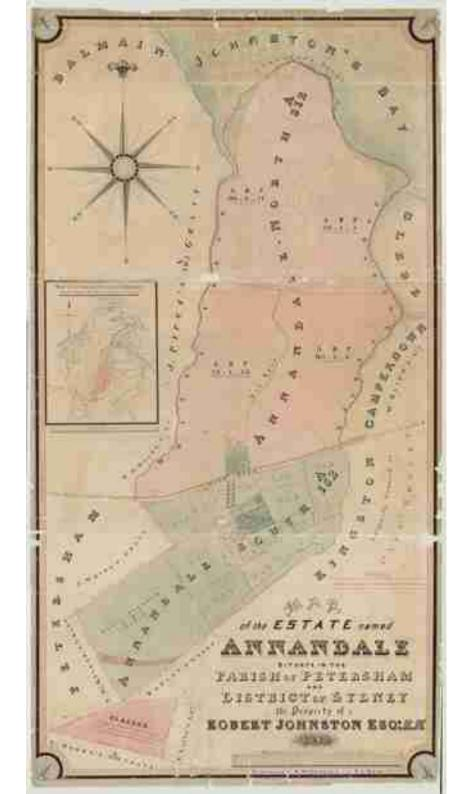


# Land Grants along White's Creek

- John White (Hammond Hill Farm)
- George Johnston (Annandale Farm)
- John Piper (Piperston)
- Martha Moore (possibly Thomas Moore and Rachel Turner's daughter or John White's daughter)
- Macquarie 1816 proclamations prohibiting natives to carry weapons within 1mile of British Subject's farms.

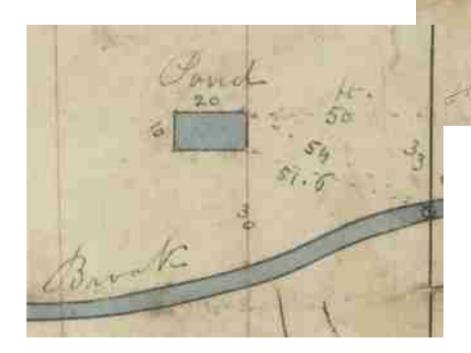
Map of the Estate named Annandale situate in the Parish of Petersham and District of Sydney the property of Robert Johnston Esq. R.N. [cartographic material] / Surveyed by R.W. Goodall and P.L. Bemi. Call No Z/M3 811.1823/1843/4 Digital Order No a5010004 http://acms.sl.nsw.gov.au/album/albumView.aspx? itemID=940868&acmsid=0

LMC HAC 15 November 2014, Marghanita da Cruz



#### Ponds & Brooks 1822

**Piperston** 

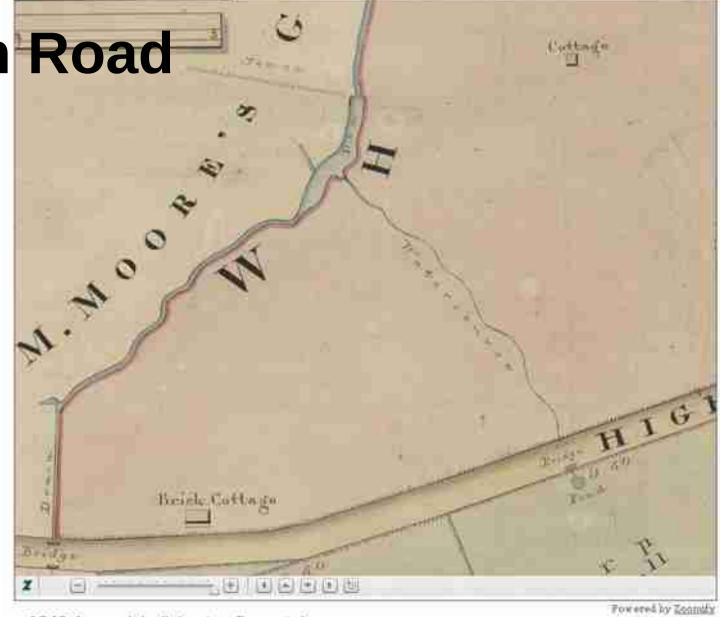


Piper's land, Leichhärdt [cartographic materials SLNSW Call No.Z/M2-81/1.1822/1841/1

Digital Order No c016690001

# 1843, High Road


- Brick Cottage
- Annandale
   House Pond
   (Marrickville
   LGA)
- Dam (Reserve St)
- Drain at Bridge
- 2nd cottage possibly Daub & Wattle



1843 Annandale (Johnston Property) http://acms.sl.nsw.gov.au/album/ltemVlewer.aspx?ltemid=940868

#### **1843 Well**

- Well
- Truncated
   Watercourse
   western side
   (Piper Estate)
- Watercours
   e eastern
   side(Johnst
   on Estate)



#### **1843 Water in Subdivision of Piperston**

Lots 31 to 37 are upon High-street [Catherine Street], with **Johnstone's Creek at their back**.

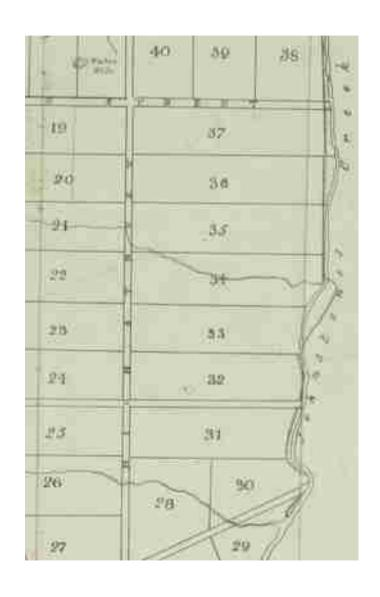
Lots 38 to 40 are with: frontages on Piper Street, with the same access., .

Lot 41 is a large corner piece of land of twelve acres, with reserved access to Piper street and appears the commencing point of land of Johnstone's Bay. being partially a flat tea tree brush, small farm of twelve acres acres.

There are **several water-courses** described on tihe property; two of which are crossed by High Street

towards the creek to a light sandy soil;

1842 'Advertising.', Australasian Chronicle (Sydney, NSW: 1839 - 1843), 22 February, p. 3, viewed 28 October, 2014, http://nla.gov.au/nla.news-article31735106



# Reservoirs & Tanks (1860s)

Cowan – Israel Soap and Candleworks, Johnston's Point:

"Near to this place are **two reservoirs** of water, the larger of which is cut in the solid rook, and measures 100 feet by 6O,,with depth of twenty feet; these are kept constantly full by surface drainage from the high land near." 1864 'COLONIAL INDUSTRY.', Empire (Sydney, NSW: 1850 - 1875), 12 May, p. 5, viewed 5 November, 2014,

http://nla.gov.au/nla.news-article60582637

"The premises are plentifully supplied with water from a large underground tank." 1867 'Advertising.', The Sydney Morning Herald (NSW: 1842 - 1954), 12 October, p. 10, viewed 5 November, 2014,

http://nla.gov.au/nla.news-article28607742

MAIN BALMAIN ROAD, opposite its junction with the reserved road leading to Helsariiiel, the property of G. W. Lord, Esq; together with the genteel verandah COTTAGE residence erected tho'oon, containing passage, four rooms, and kitchen, with stable, Bhcd, &o A never failing supply of water is obtained from a bricked cemented reservoir, estimated to contain nearly 2000 gallons. This is a very desirable small suburban residence, conveniently situated within easy walking distance of the Petersham railway station and the omnibus stand at Petersham. The land is good, and well adapted for an orchard and garden. Plan at the Rooms. -1867 'Advertising.', The Sydney Morning Herald (NSW: 1842 - 1954), 12 October, p. 10, viewed 5 November, 2014,

http://nla.gov.au/nla.news-article28607742

# Sydney Water Supply (1867)

The Balmain Council Clerk wrote in his submission to the Sydney Water Supply Commission, to support the municipality's case for a connection to mains water:

"The municipality is supplied at present by private wells, rain water collecting off roofs in tanks and by a small creek that is fast becoming a second tanks stream...

The city council did not even entertain the idea of a pipeline via Glebe Island." p171 of 1869 Report



#### 1890 Subdivision of Annandale

- Cottage (under Young St)
- Annangrove
- Annandale Cottage
- Pond (Johnston's Farm)

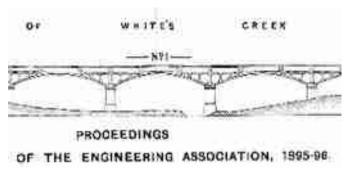
c1890 http://nla.gov.au/nla.map-lfsp48-s1-sd-cd

Pritchard, W. (William)Plan of north Annandale [cartographic material] 1890. MAP Folder 4a, LFSP 48. Part 1. http://nla.gov.au/nla.map-lfsp48-s1-sd-cd

# White's Creek Aqueduct & Canal

#### **Construction of Stormwater Channel 95**

- 1898 Rozelle Bay to Booth S
- 1909 Styles St to Ferris Ln
- 1925 Booth St to Hill St & beyond Styles St
- 1935 Walls raised Piper St to Parramatta Rd



X - Monier structures. Elevation of White's Creek and Johnstone's Creek aqueducts, AE CutlerOpen Journals, University of Sydney http://openjournals.library.usyd.edu.au/index .php/EANSW/article/view/3256

Heritage item Number 4570343 Whites Creek Stormwater Channel No 95 http://www.sydneywater.com.au/SW/water-the-environment/what-we-re-doing/Heritage-search/heritage-detail/index.htm?heritageid=4570343

The Whites Creek Sewage
Aqueduct was completed
in 1897.. Northern Main
Sewer extension of the
Bondi Ocean Outfall
Sewer..."

http://www.sydneywater.com.au/SW/water-the-environment/what-we-re-doing/Heritage search/heritage-detail/index.htm?heritageid=4570954

## Industry along White's Creek

- Wishaw Dairy 31 White Street
  - Francis Hemming, Thomas Elliott, Isaac Tester and Peter Trancred had **bone boiling** operations between Piper Street, where Hemming Operated and Johnston's Bay. (P41)

Mitchell, John 2007, Francis Hemming of Leichhardt: a bone boiler, 1810-1883, J. Mitchell, Lidcombe, N.S.W)




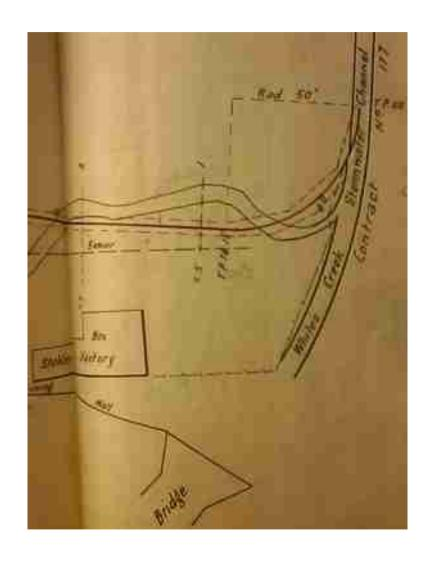
Leichhardt Library, Local History

#### **Conversion of Stream to Canal**

# Straightening White's Creek Tributary into a Channel

Source: Leichhardt Stormwter Drainage Channel (White's Creek) Land Resumption 1912-1916 State Records NSW 9713-7-2598-3






### **Annangrove Cottage**

- Stanley Jevons lived at Annangrove cottage around 1850 and left us a diary, with description of cottage and photographs.
- Chimineys of Cottage visible behind shop façade cnr of Parramatta Road and Macquarie St.





Jevons Family Papers ,Image No: JRL023304tr Rylands Collection, Manchester University


### **Annandale Cottage**

- Also known as Macquarie Lodge
- Narcissus Arguimbau RN (Leichhardt Councilor 1890)
- Later Queen Victoria Hospital
- Now Holy Family Convent
- Bricks from 1980s
- modifications to building



## Dam, Styles Street

 Rare Sandstone Wall (1990) Catchment Study





Thorp W. White's Creek Catchment Study. Heritage Assessment.. 1990.

http://dx.doi.org/10.4227/11/504596EC61B27

Old fashioned hand water-pump above a well (circa 1930)

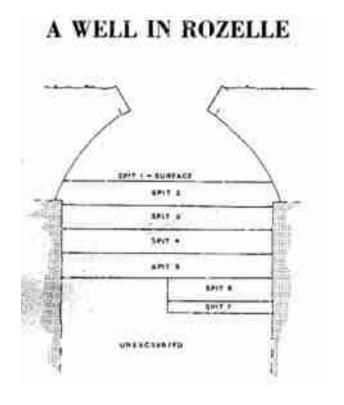


Hood, Sam, 1872-1953 SL NSW hood 06714

#### A Well in Rozelle

 Petocz D. A Well in Rozelle: Report of the Excavation and Analysis of the Well at 63 Nelson Street, Rozelle, N.S.W.. 1984. NSW Archaeology Online: Grey Literature Archive

http://dx.doi.org/10.4227/11/5045A705D9FDB



# Excavation (Orchard), White's Creek Valley 10 October 2014





#### Recommendation



#### Motion:

That Leichhardt Council establish a framework and program to document, list, explore and protect sites of potential Archaelogical Heritage & Infrastructure including but not limited to Annangrove Cottage, Annandale Cottage, Sandstone Wall (Styles St), reservoirs, wells, dams, clay pipes in the White's Creek Catchment.

http://ramin.com.au/annandale/whitescreek-history.shtml

Marrickville Council Archaelogical Summary Sheet AR02 ANNANDALE HOUSE, Stanmore c1799 (Demolished 1905)
http://www.marrickville.nsw.gov.au/Global/marr/marrwr/\_assets/main/lib65120/archaeology%20summary%20sheet%20ar02%20oct%202001%20annandale%20house.pdf

"No specific archaeological sites have been identified in this or past studies and no field work has been undertaken in the study area. In Leichhardt the Heritage Study proposed a framework for the management of archaeological sites in the development process rather than attempting to identify the individual, and largely invisible, resource. It has been noted, however, that nearly all of the sites identified as inventory items could and are likely to contain sub-surface evidence of past use and occupation that could be exploited in an archaeological manner to provide evidence of past activity.

The Leichhardt framework, which has not been formally adopted by Council at this time, recommends a course of action commensurate with the chronological age of the item or area to be disturbed, age being the only indicator of possible rarity. Until a specific proposal is defined it is impossible to determine a likely archaeological resource underlying the heavily developed urban area."— White's Creek Catchment Study: Heritage Assessment pg 22 (Special Environment Programme, Catchment Management Study, Whites Creek SWC No 95. Main Report August 1990 Water Board/New South Wales Gov.

"The Wide streets of Annandale provide an idal opportunity for the development of green corridors. The excess tar oud be removed and replaced with native plants, which allow more water to infiltrate the soils and reduce flooding and pollution" - Water is Life 3: Councils The Big Landholders, Ted Floyd, Convenor, Friends of the Earth, 1996.